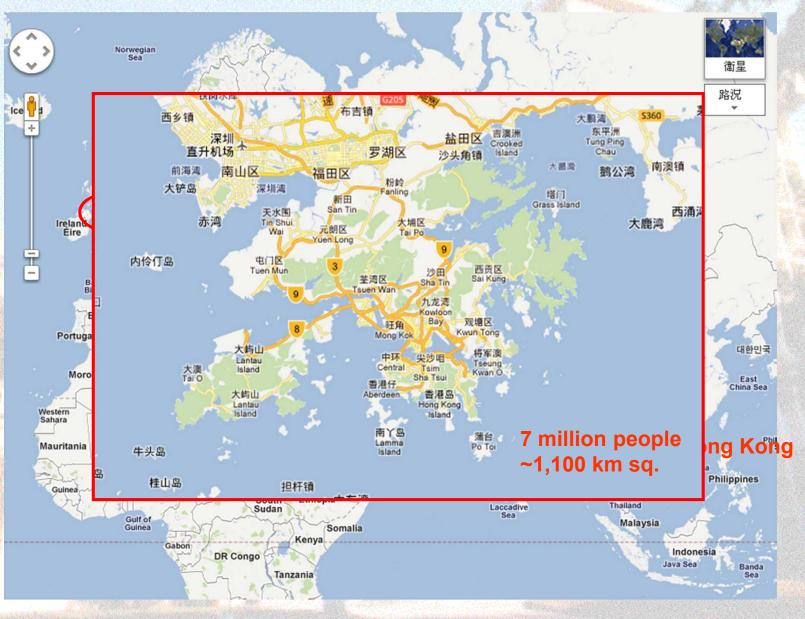


Application of NWP products and meteorological information processing system in Hong Kong

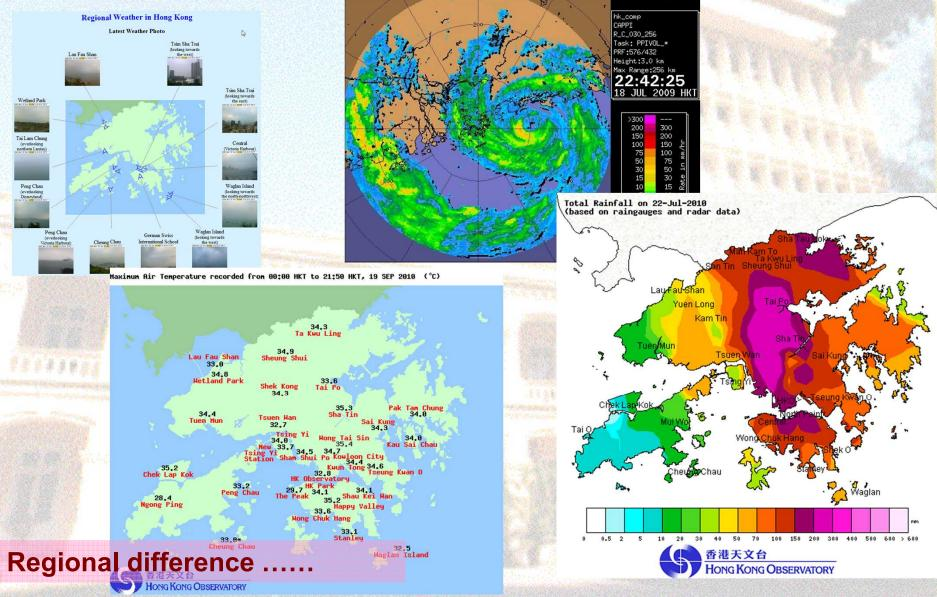
Y.S. Li Scientific Officer Hong Kong Observatory (ysli@hko.gov.hk)





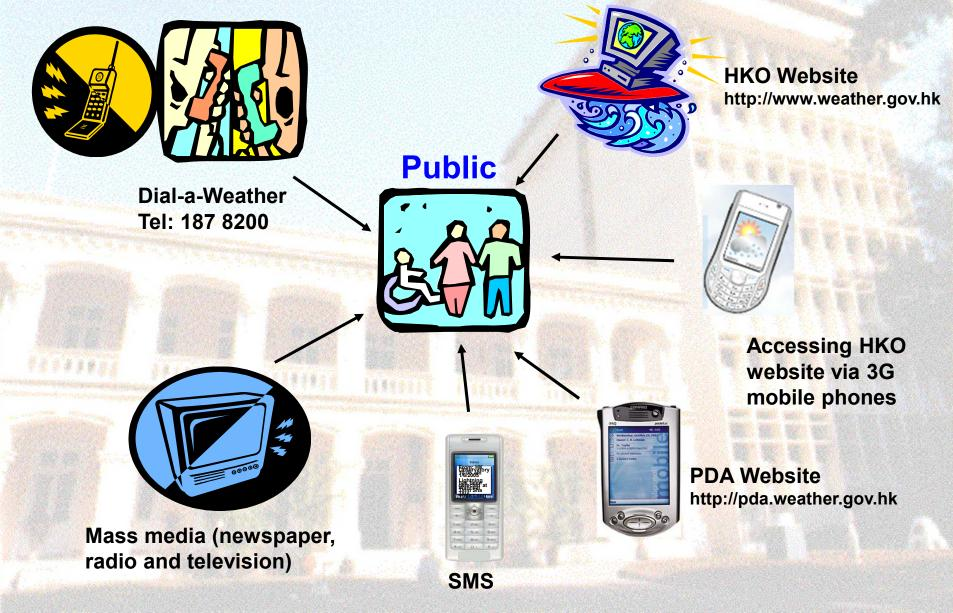


Regional weather in Hong Kong






Dissemination of weather information





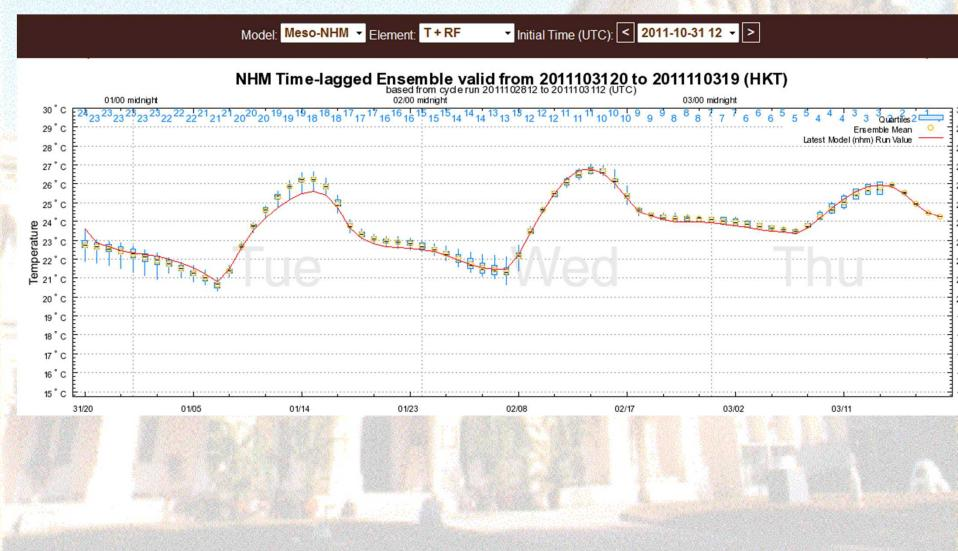
HKO's Regional Model

AIR (Atmospheric Integrated Rapid cycle forecast model system)





Meso-NHM Time-lagged Ensemble

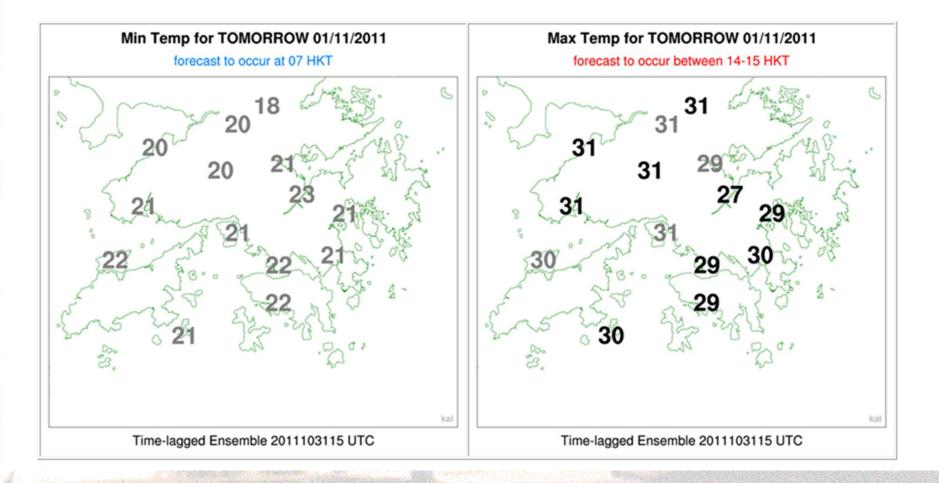




Regional Temperature Forecasts


Meso-NHM Kalman Filtered Regional Temperature Forecast

Bias Charts | Past Data | Today | Tomorrow | Day after Tomorrow Linear Regression

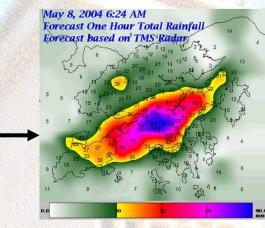





Nowcast Tool – SWIRLS







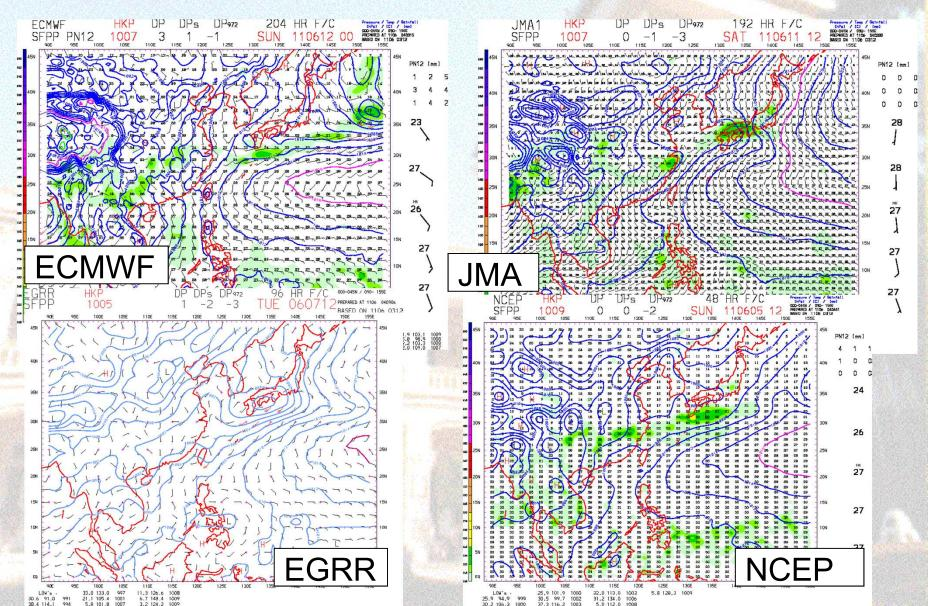




Amber!

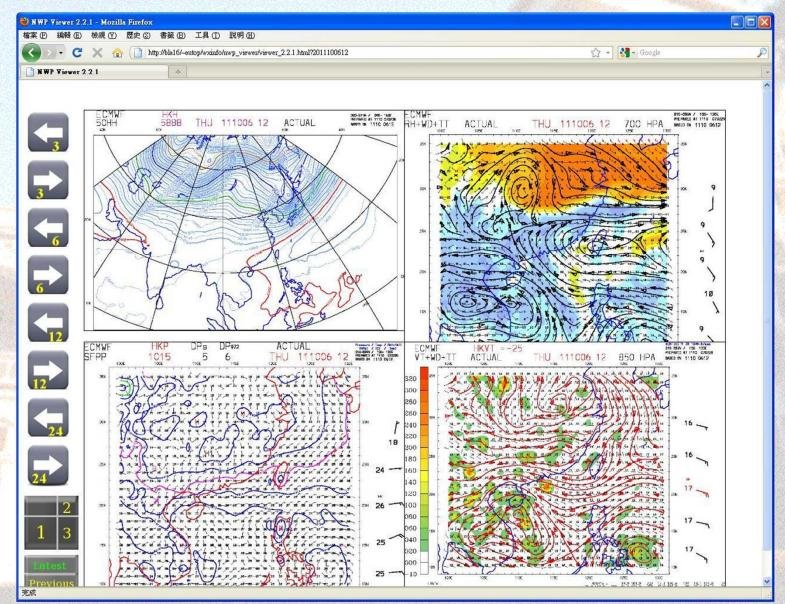
Disable Alarm
 Update



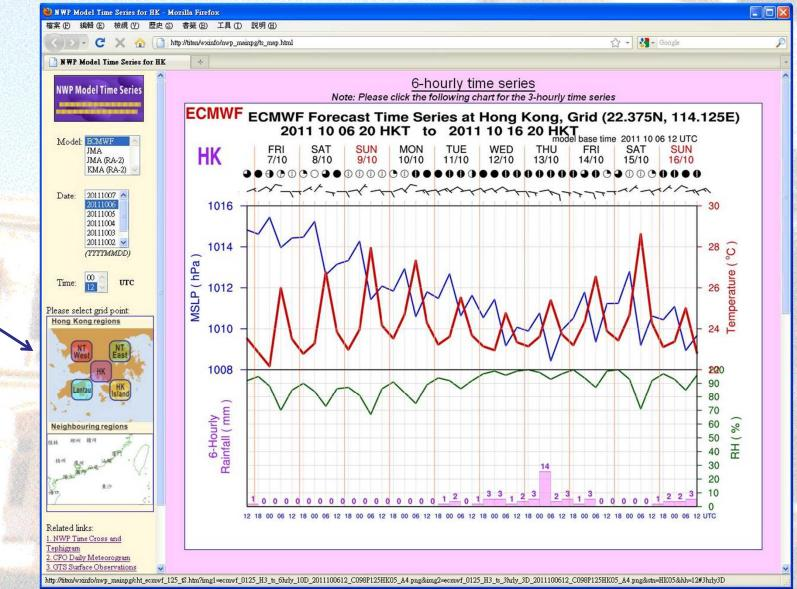




NWP Viewer

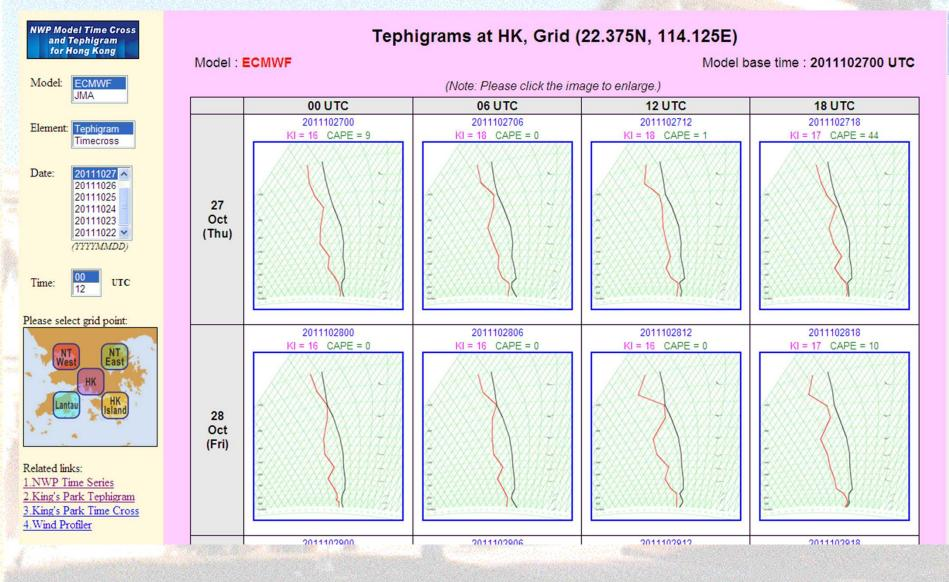




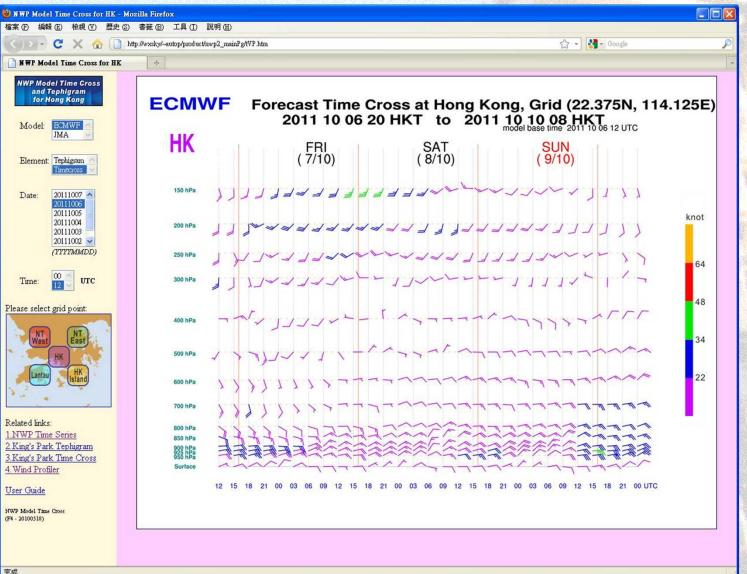


Different grid points over HK



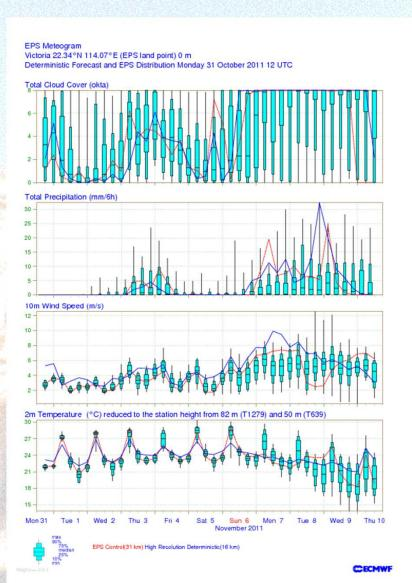


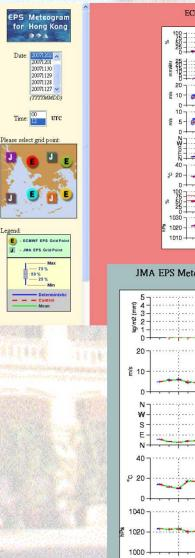


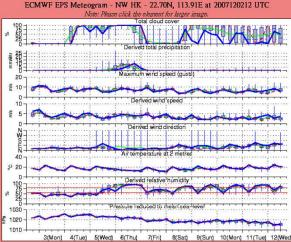




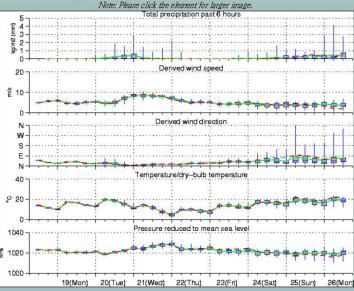
EPS Meteogram





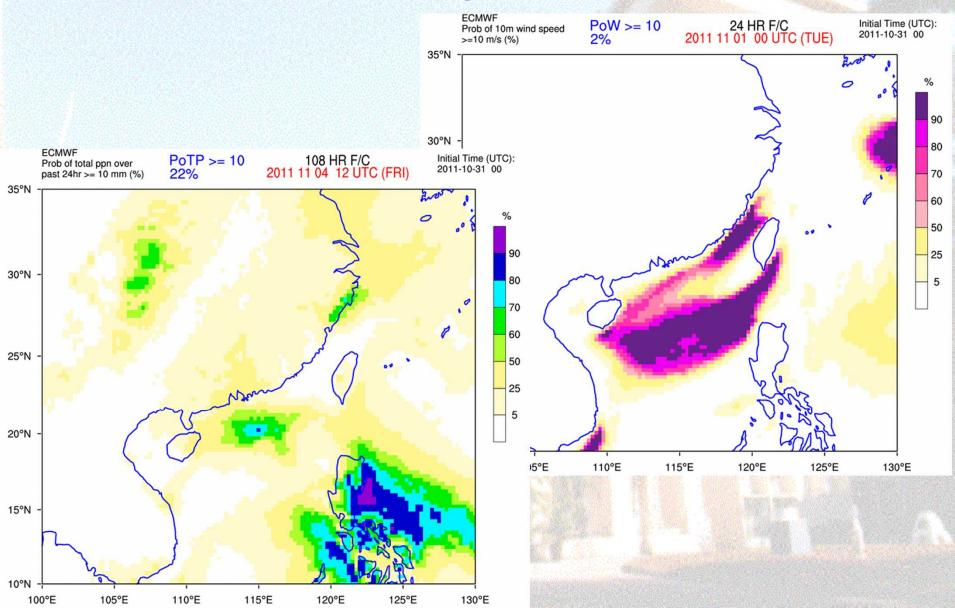


JMA EPS Meteogram - NE HK - Sea Point 22.5N, 114.75E at 2005121812 UTC



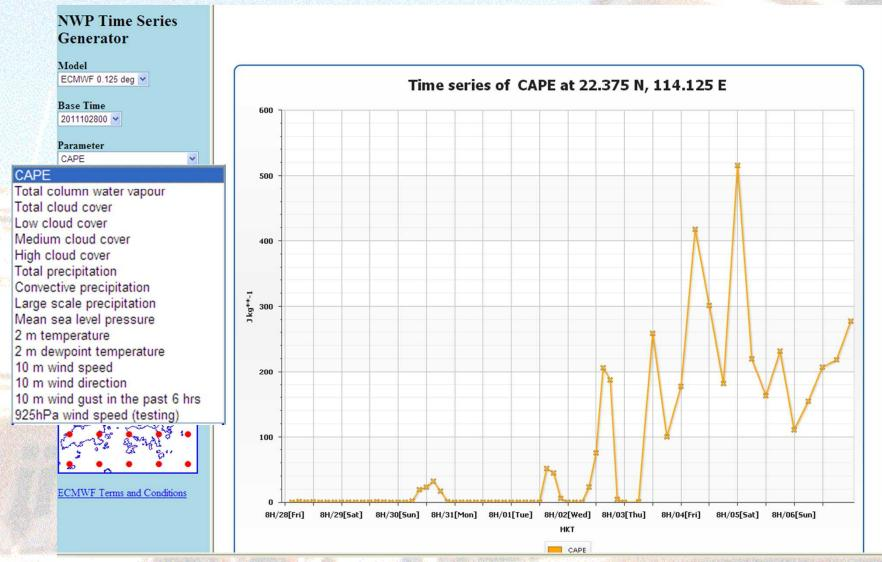


Probability Forecasts

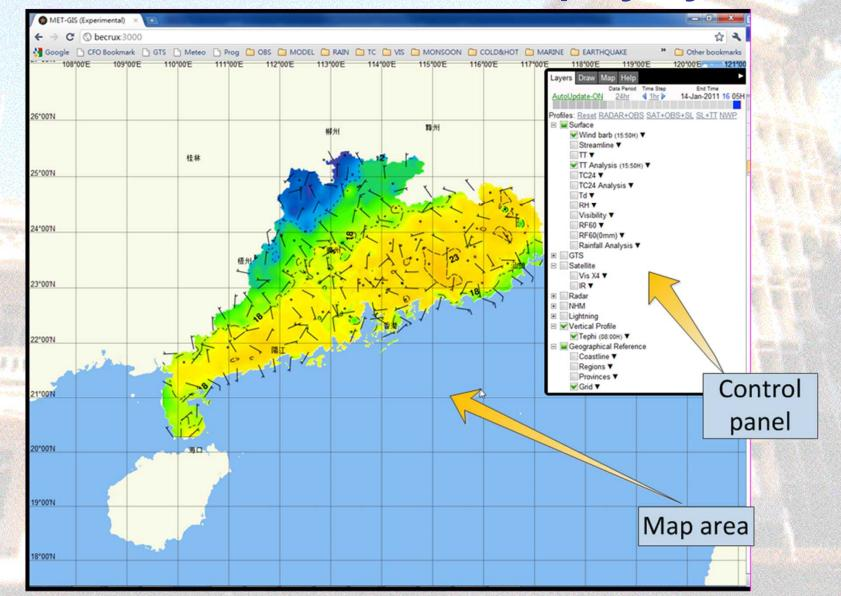




NWP Time Series Generator



~



香港天文台

HONG KONG OBSERVATORY

* C Other bookmarks

Actions:

香港天文台

IDD Portal

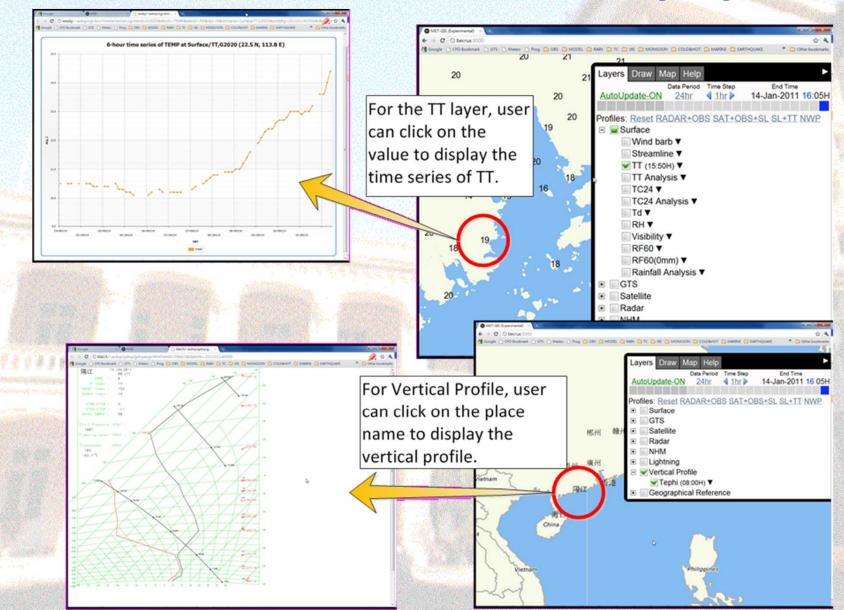
C () becrux 3000

IONG KONG OBSERVATORY

 Hold the left mouse button to drag the map.

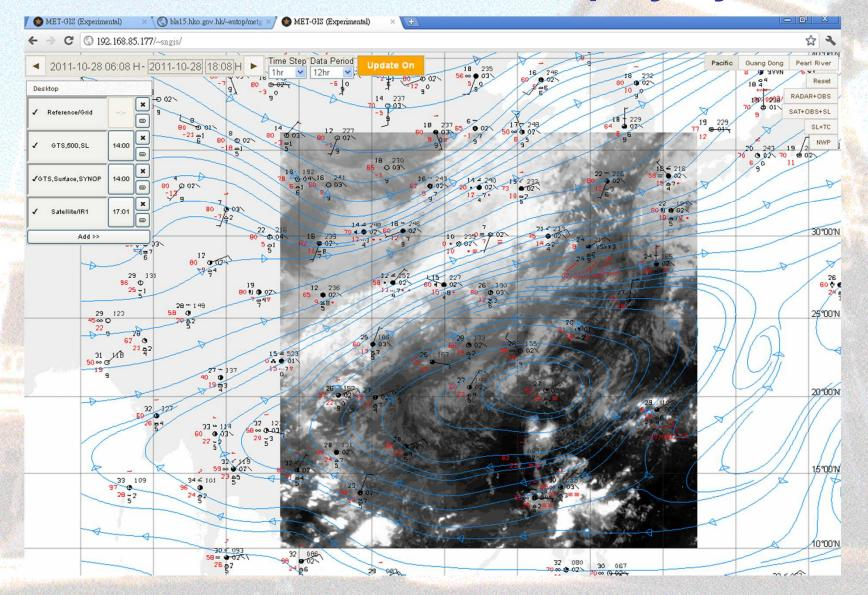
🖁 Google 📄 CFO Bookmark 📄 GTS 📄 Meteo 📄 Prog 🛄 OBS 🦳 MODEL 🚞 RAIN 🚞 TC 🚞 VIS 🛄 MONSOON 🚞 COLD&HOT 🚞 MARINE 🦳 EARTHQUAKE

- Double-click the left mouse button to zoom-in or use the mouse wheel to zoom-in or zoom-out.
- Hold the left-shift key and the left mouse button to define a zoom area.



香港天文台

HONG KONG OBSERVATORY



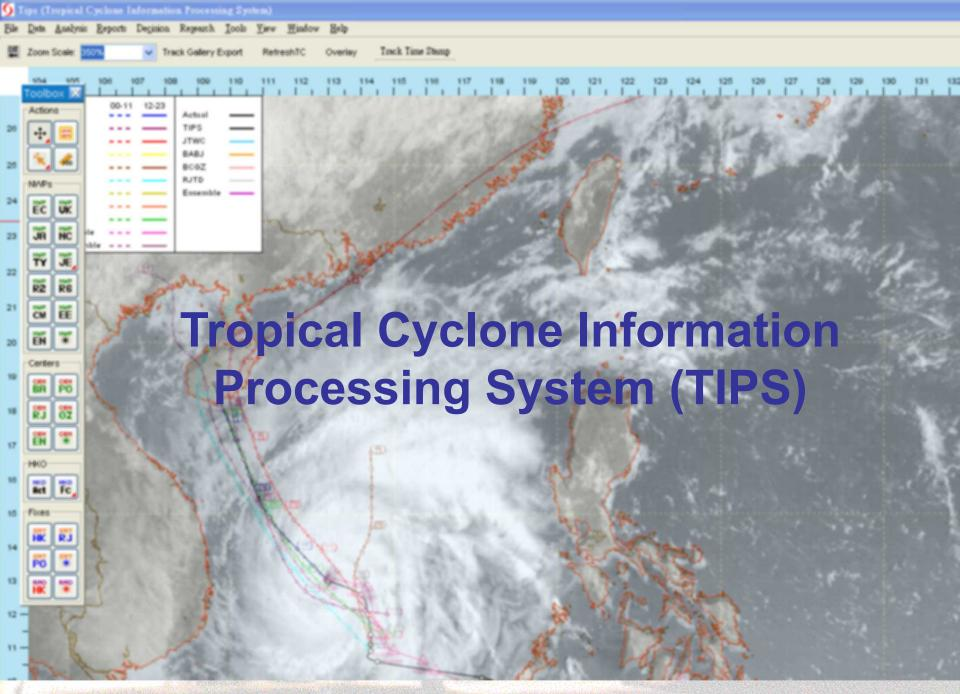
香港天文台

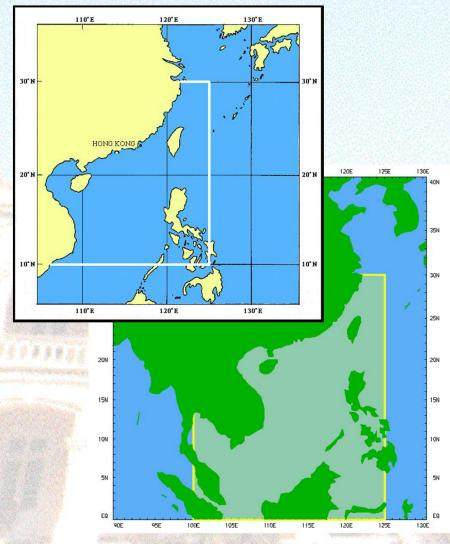
HONG KONG OBSERVATORY



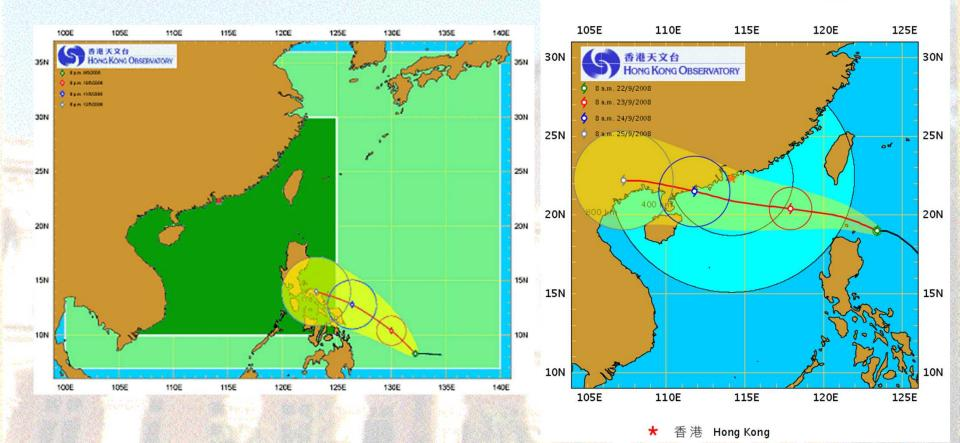
Challenges

- Quick User Interface Response
- Short Data Update Time
- Data with Time Dimension
 - Extensibility
 - Maintainability





- TC within 10-30N, 105-125E, issue 3-hourly shipping warning
- TC within 0-30N, 105-125E, issue additional GMDSS urgent messages
 - Provide a short synopsis including actual position, intensity, max wind speed, movement, high wind radii, etc)
 - Provide 24-hourly TC forecast position and intensity up to 72 hours ahead for shipping warning



Provide TC tracks twice a day

Provide TC tracks in every 3 hours



Major functions of TIPS

- Integrate all TC related information and data
- Assimilate TC track data for computation of an ensemble track for operational forecasting
- Compute key parameters for evaluating local impact to facilitate warning decisions
- Generate and dispatch forecast and warning products to the local public and other weather centres



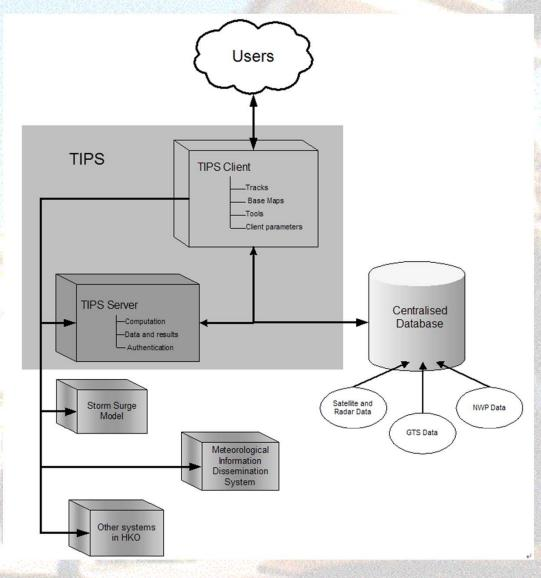
System Design

- Modular design
- Client-server
 architecture

1141411

 Programming language – Java

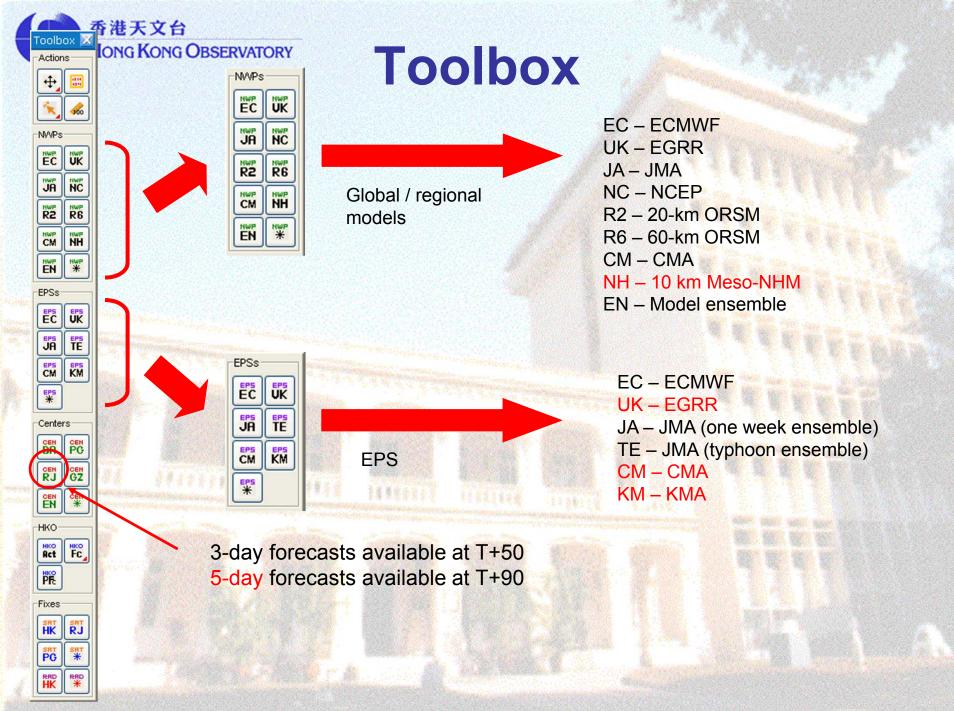
1111111





Data sources

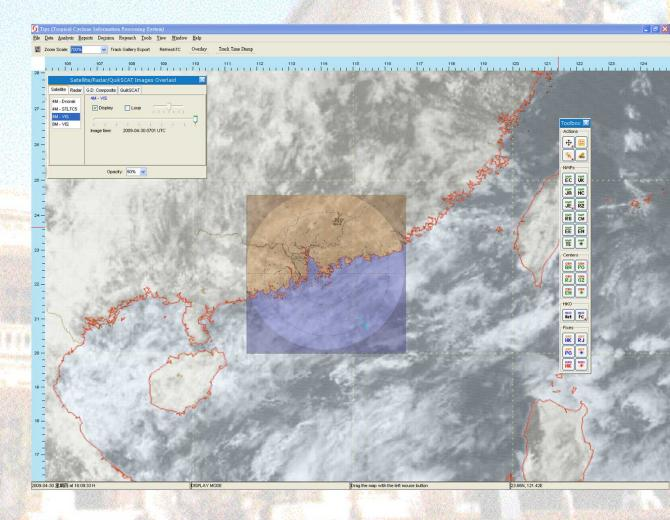
- Subjective forecast positions from HKO and other meteorological centres
- TC analysis data, such as satellite and radar fixes
- NWP model forecast positions (HKO, CMA, JMA, ECMWF, UKMO and NCEP)
- Satellite and radar images





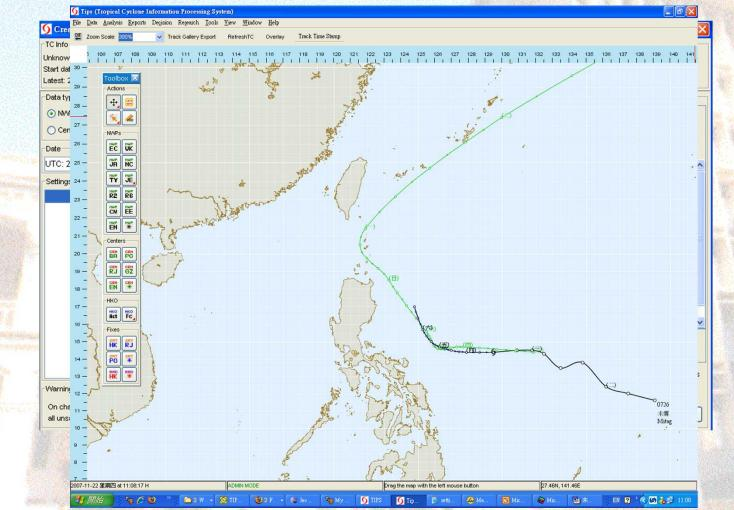
Display of different data sources

- Subjective forecast positions from HKO and other meteorological centres
 - TC analysis data, such as satellite and radar fixes
- NWP model forecast positions
- Satellite and radar images



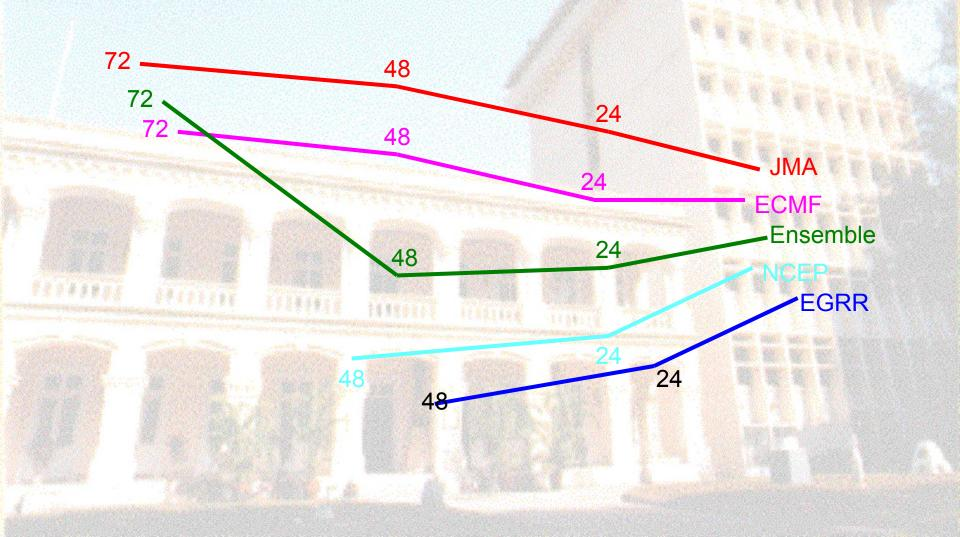


Calculation of Ensemble Track with data from NWP models



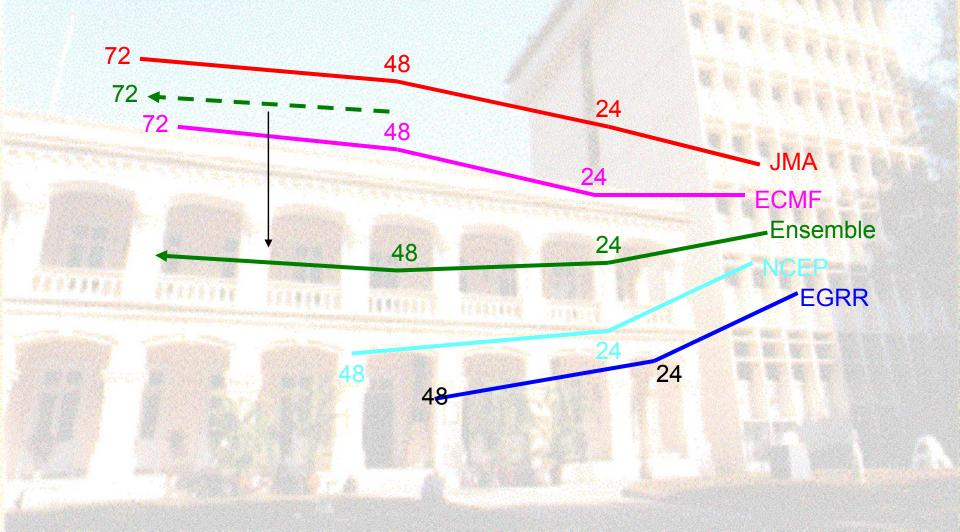


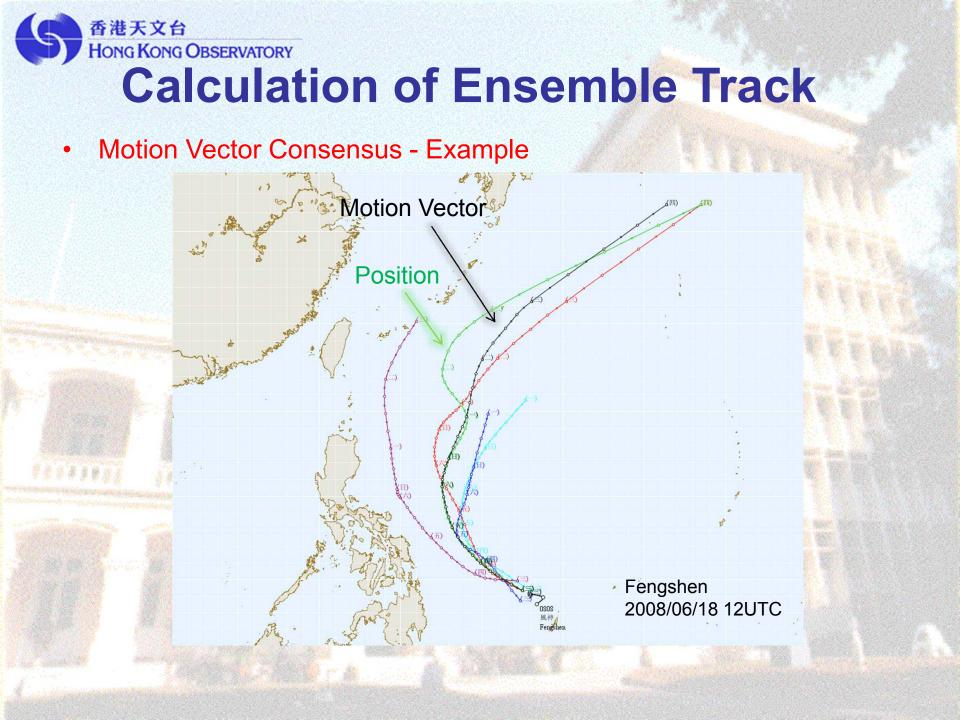
Calculation of Ensemble Track Motion Vector Consensus





Calculation of Ensemble Track Motion Vector Consensus







Create Working Track

Toolbox

Actions

Press "Drag a poin •

25.0

Fc 0 hr - Past 6 hrs moving speed & direction

119.4

Fc 12 hrs - Forecast 12 hrs moving speed & direction Fc 24, 48, 72 hrs - Forecast 24 hrs moving speed & direction

5

47

54

60 66

72

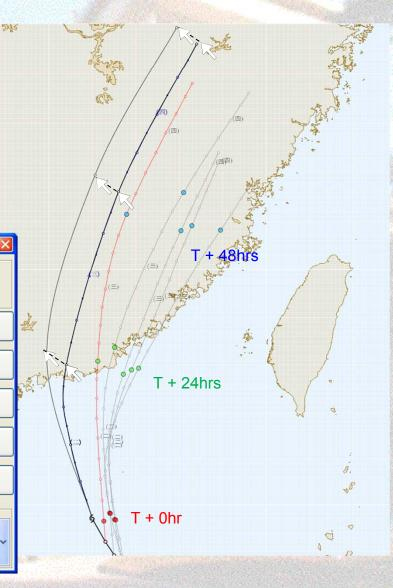
- Drag the working tr •
- Speed and direction • in the table will be changed **O** Create or edit accordingly TC Info T HKO ID: 0808 (08)

	ooint ng tra	" but ack	tton		g a point	
irec vill	ctior be	I				
	ate or edit w	orking (HK)	0) tracks - Sir	nple Mode	×	
Start dat	te: 2008/06/17	i) Fengshen 風 7 12 UTC; End () UTC 17:20N 1	date: 2008/06/23	3 00 UTC		
Working Track Data					Interpolate from HKO track	
UTC: 2	008/06/23 0	10 hr		* >	Interpolate from	
Fc hrs	Lat	Lon	Speed(kts)	Dir(deg)	N/VP ensemble	
0	17.2	117.8	11	326		
6 12					Create from	
18			-		last point	
24	20.9	116.8	10	345		
30					Create from scratch	
36						
42	23.7	118.0	8	23	Save selected	
	20.1					

to Database

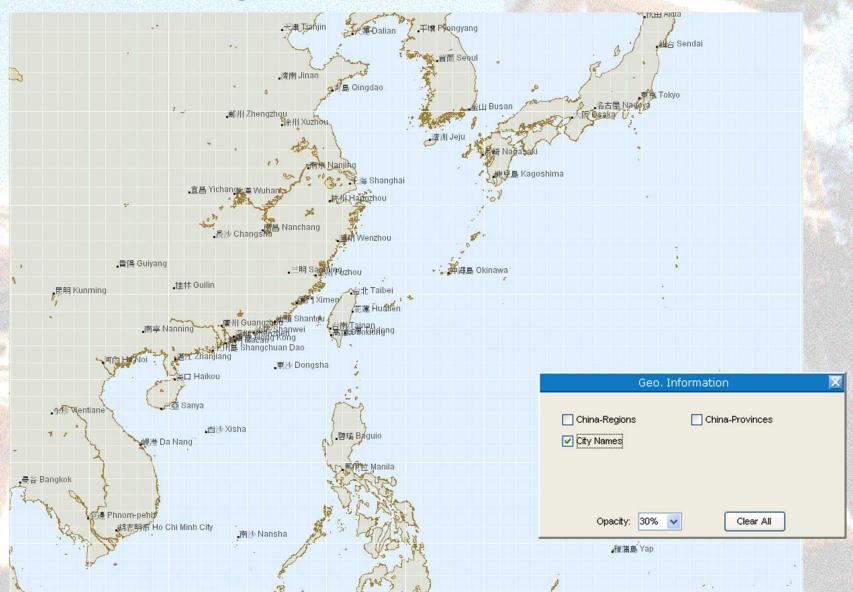
Fc Interval (hr)

24





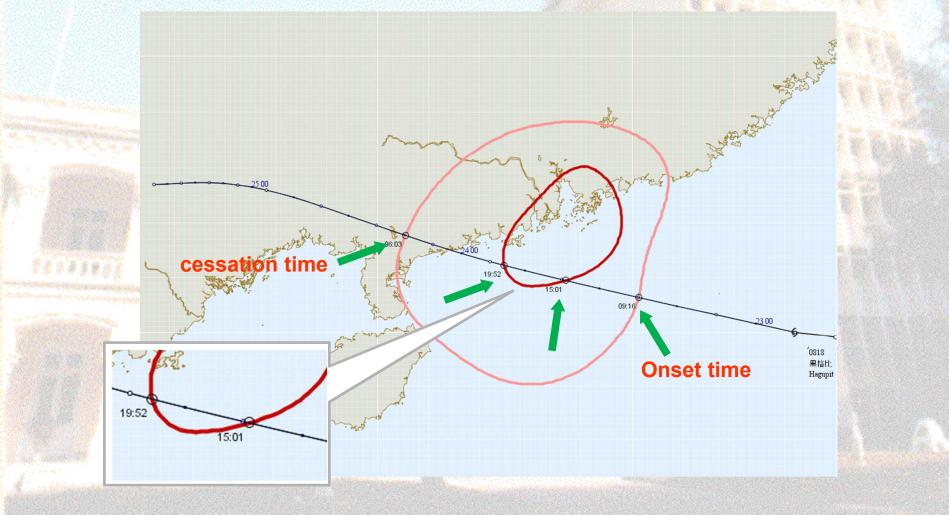
Geographic Information





Decision Support

Critical information: distance and time of TC's closest approach to HK, location and time of landfall, onset and cessation of strong and gale force winds, storm surge, etc.

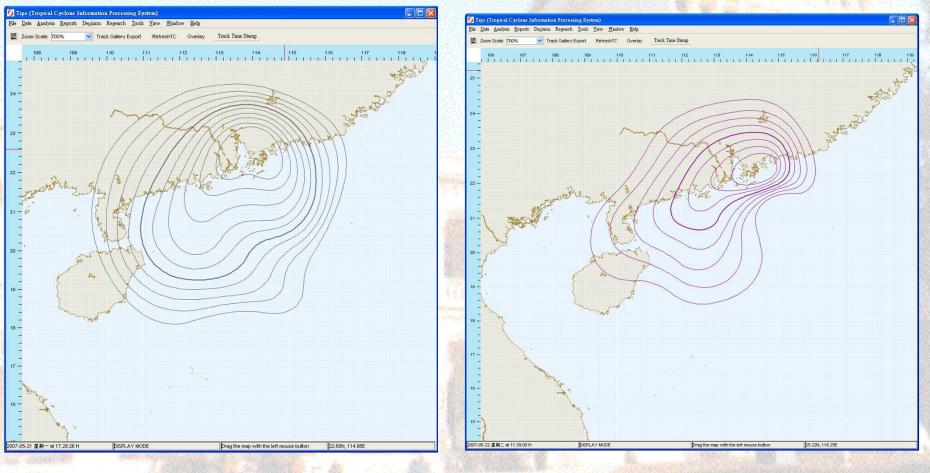




Probability Forecast of Strong/Gale Winds

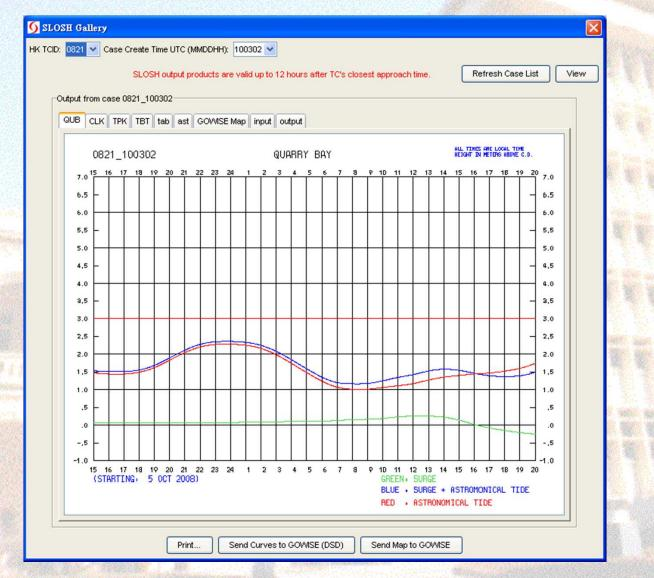
Strong wind probability isopleths

Gale wind probability isopleths



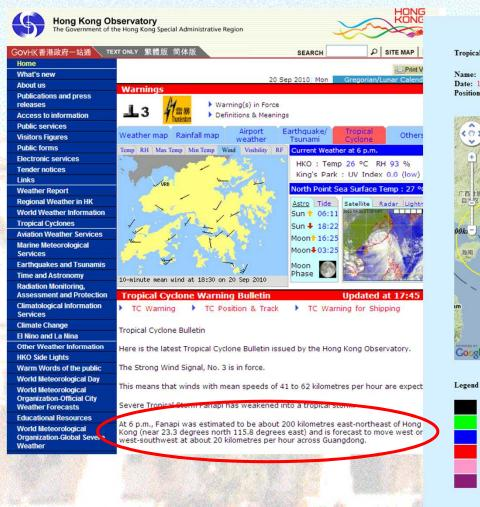
香港天文台 HONG KONG OBSERVATORY

Prediction of Local Storm Surge Levels





Generation of Forecast Bulletins and Warning Products for the Public



Tropical Cyclone Track Information (Beta Version)

Tropical Cyclone: CONSON ¥

Name:Severe Tropical Storm CONSONDate:13 Jul 2010Position:14.3 N, 124.1 EMaximum

Time: 11 HKT Maximum sustained wind: 110 km/h

Map



Tropical Depression

Severe Tropical Storm

6

Tropical Storm

Severe Typhoon

Super Typhoon

Typhoon

Tropical Cyclone Warning for Shipping

Position Tropical Cyclone Warning | Track and Positions of Tropical Cyclones Classific Current Weather | Local Weather Forecast | 7-day Weather Forecast Max wir South China Coastal Waters | Marine Forecast Severe Weather Information Centre

Bulletin issued at 16:00 HKT 20/Sep/2010

Satellite Terrain

Tropical Cyclone Warning

At 200600 UTC, Severe Tropical Storm Fanapi (1011) with central pressure 980 hectopascals was centred within 60 nautical miles of two three point four degrees north (23.4 N) one one six point three degrees east (116.3 E) and is forecast to move west at about 13 knots for the next 24 hours.

Maximum winds near the centre are estimated to be $55\ \rm knots$.

• Low Pressure Are Radius of over 33 knot winds 60 nautical miles. Radius of over 47 knot winds 30 nautical miles. Radius of over 2 metre waves 120 nautical miles.

- classifications of the Forecast position and intensity at 210600 UTC
 - Analysed Two two point seven degrees north (22.7 N) One one one point three degrees east (111.3 E)
 - Forecast Maximum winds 35 knots.

Pasttrad Forecast position and intensity at 220600 UTC

----- Forecast Two one point eight degrees north (21.8 N) One zero nine point zero degrees east (109.0 E) Maximum winds 20 knots.

Forecast position and intensity at 230600 UTC Dissipated over land.



114381

111111

甚至慈盛原毒

Thank You!