

Severe Weather Forecasting Demonstration Project (SWFDP)

Peter Chen

Chief, Data-Processing and Forecasting System Division Weather and Disaster Risk Reduction Services Department

David Richardson ECMWF



WMO Members – a reality check

WMO Operational weather forecasting

- WMO's World Weather Watch System (Obs, Telcom, Forecasting)
- Numerous advanced NWP Centres
- Many low-capacity NMHSs in developing and least developed countries

Role of National Meteorological Hydrological Services

Daily forecasts, weather warnings, information

Delivery of meteorological services (routine, specialized)

Delivery of <u>authoritative</u> warnings - general public, disaster managers, civil protection authorities, important societal sectors (e.g. transportation)



Severe Weather Forecasting Demonstration Project (SWFDP)

Vision for improving severe weather forecasting and warning services in developing countries (Cg-XV, 2007)

"NMHSs in developing countries are able to implement and maintain reliable and effective routine forecasting and severe weather warning programmes through enhanced use of NWP products and delivery of timely and authoritative forecasts and early warnings, thereby contributing to reducing the risk of disasters from natural hazards."

WMO Strategic Thrusts

- ✓ Improved Service Quality and Service Delivery
 - ✓ Improved delivery and access to high quality weather, water, related environmental <u>predictions</u>, information, and services
 - ✓ Reduced risks and potential impacts of <u>hazards</u>
- ✓ Strengthening Capacity Building



Severe Weather Forecasting Demonstration Project (SWFDP)

SWFDP Main Goals

- ✓ Improve Severe Weather Forecasting
- ✓ Improve lead-time of warnings
- ✓ Improve interaction of NMHSs with users, including media, disaster management and civil protection authorities, and user communities in the various socio-economic sectors (e.g. agriculture, fisheries, etc.)

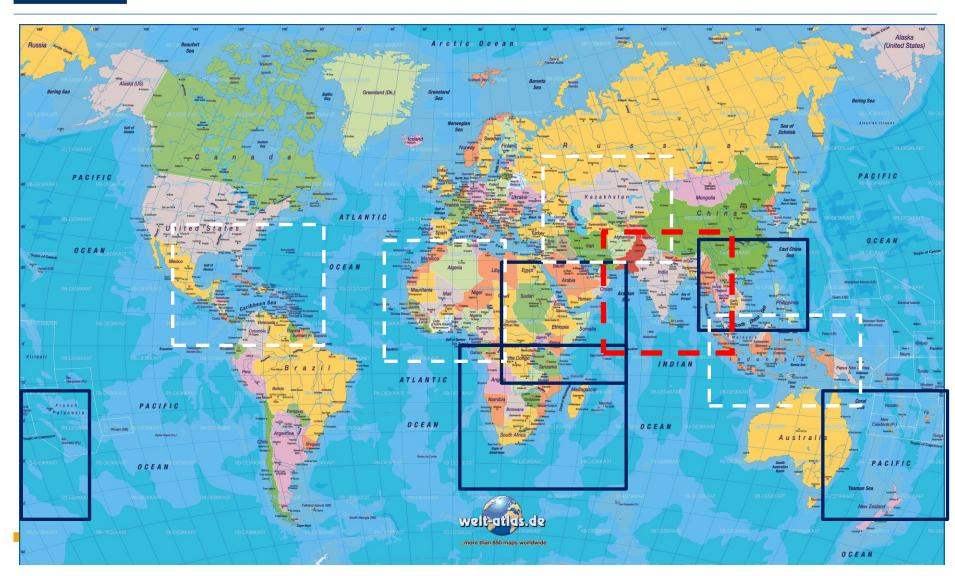
SWFDP provides a practical and beneficial platform for <u>preparation</u> and <u>dissemination</u> of multi-hazard, early warnings

SWFDP Regional Subprojects

- ✓ <u>Southern Africa</u> (ongoing; 16 countries; RSMC Pretoria)
- ✓ <u>South Pacific Islands</u> (ongoing; 9 Island States; RSMC Wellington)
- ✓ Southeast Asia (in development, 4 countries; possible start-up 2011)
- ✓ Eastern Africa (in development, 6 countries; start-up Sept. 2011)
- ✓ <u>Bay of Bengal</u> (in development, 6 countries)



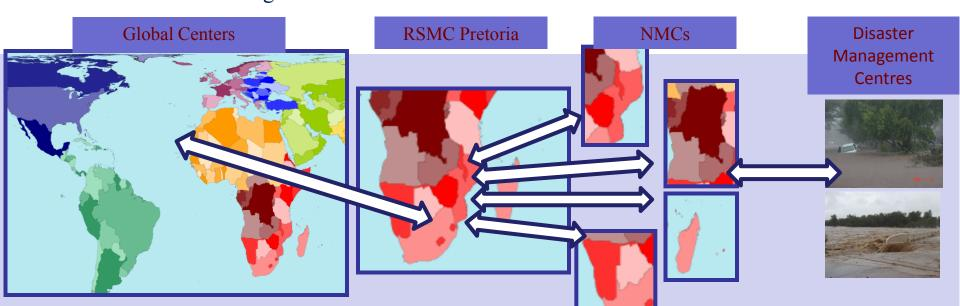
SWFDP Regional Subprojects





SWFDP Cascading Forecasting Process

- Global NWP centres to provide available NWP and EPS products, including in the form of probabilities, cut to the project window frame;
- <u>Regional centres</u> to interpret information received from global NWP centres, prepare daily guidance products (out to day-5) for NMCs, run limited-area model to refine products, maintain RSMC Web site, liaise with the participating NMCs;
- <u>NMCs</u> to issue alerts, advisories, severe weather warnings; to liaise with Disaster Management, and to contribute feedback and evaluation of the project;
- <u>NMCs</u> have access to all products, and maintained responsibility and authority over national warnings and services.



ECMWF support to SWFDP (as global centre)


- Specific set of products for each SWFDP on special pages on the ECMWF website (login and password needed)
- ECMWF guide to use of products for WMO Members
- Annual training course at ECMWF "Use and Interpretation of ECMWF Forecast Products for forecasters from WMO Member States"

Africa (SWFDP) > Ensemble Prediction System>

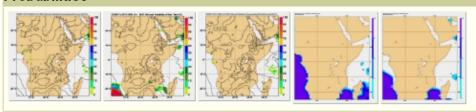
Ensemble Prediction System

- Epsgrams: Kenya Tanzania Burundi Uganda Ethiopia Rwanda
- Tropical Cyclones

Extreme Forecast Index



Probabilities



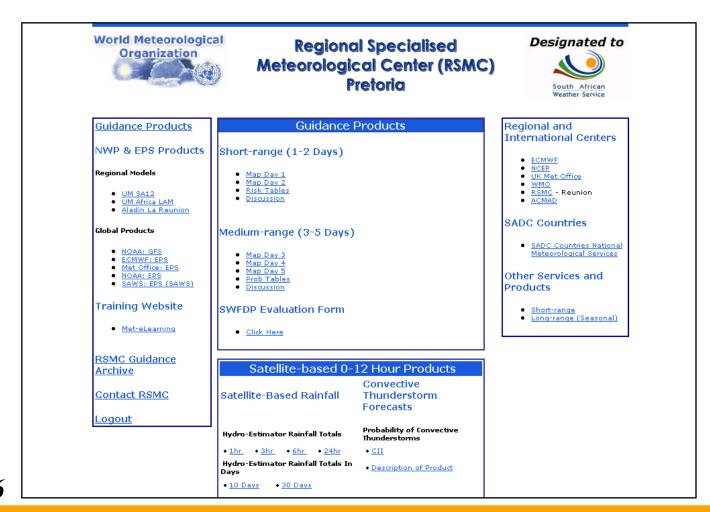
Wave products





SWFDP – Southern Africa

- •16 countries, RSMC Pretoria, RSMC La Réunion,
- •Met Office UK, NCEP USA, ECMWF



Since 2006



SWFDP – Southeast Asia



Regional Specialised Meteorological Center (RSMC) Ha Noi



Meteorological Forecasting

Logout

Note: The webpage is under-developing and some materials are testing

Guidance Products

Short-range (1-2 days)

Medium-range (3-5 days)

Satellite-based 0-24 Hour Products

Global NWP Products

Global EPS Products

Regional NWP Products

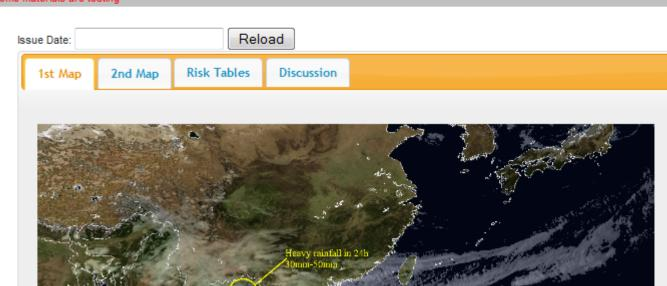
Regional EPS Products

Tropical Cyclone Products

Training Website

DOMO Cuidanaa Aaabii.a

erir dados de www.swfdp-sea.com.vn...





Proposed SWFDP – Eastern Africa – Lake Victoria (status/progress)

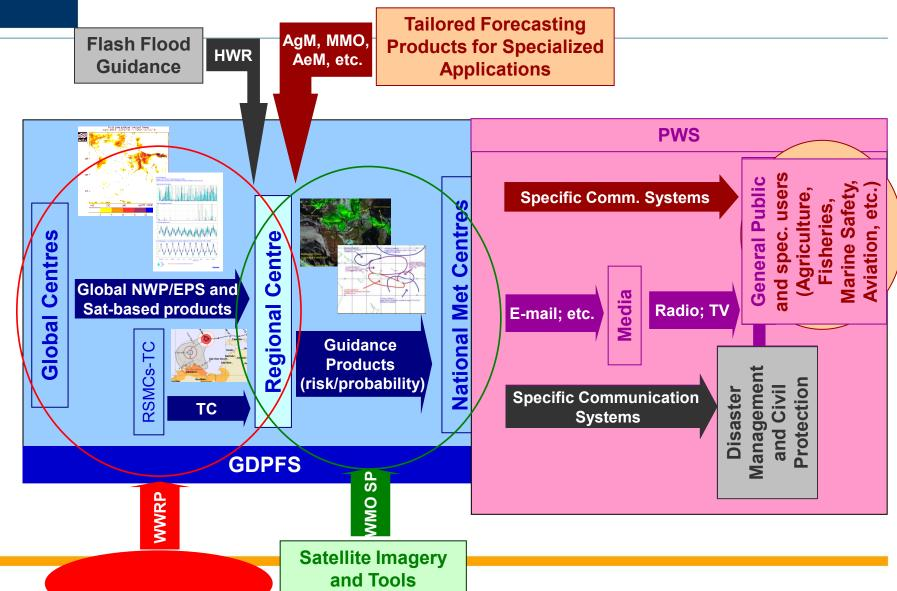
- ✓ Development in progress
- ✓ Focus on:
 - ✓ Strong winds
 - ✓ Heavy precipitation
 - ✓ Hazardous waves (Indian Ocean and Lake Victoria)
 - ✓ Dry spells
- ✓ Users: general public, disaster management, media, agriculture and fisheries
- ✓ Domains:
 - √ 5E 55E; 30N 25S (for monitoring, analyzing, predicting and verily the various severe weather events)
 - √ 31E 36E; 2N 4S

 (for the Lake Victoria)
- ✓ Global Centres: ECMWF, UKMO, NOAA/NCEP (NWP guidance material)
- ✓ MSG satellite products (EUMETSat products)
- ✓ Regional Centre: RSMC Nairobi, supported by TMA, UKMO and DWD
- ✓ National Met. Centres: Kenya, Tanzania, Uganda, Burundi, Rwanda and Ethiopia
- ✓ Start-up September 2011





SWFDP links and synergies





SWFDP Framework: realizing the benefits

- Cascading Forecasting Process
- Ongoing evaluation and feedback (near real-time, quarterly reporting on progress
- Training and consultations
- Project Evaluation at "end" of demonstration

4 Phases:

- I overall project planning (basic constructs)
- II Regional Subproject Implementation Plan development and execution
- III Regional Subproject Evaluation and Conclusion
- Phases II and III activities carried out within Regional Subproject, in consultation with the Steering Group
- Phase 4 matured projects (CBS => RA management)



SWFDP Southern Africa Evaluation (1)

- Improving forecasting of severe weather
 - Very positive impact, increased skill and confidence
 - Probabilistic products very significant, helpful
- Improving leadtime of warnings
 - Significant for advisories & warnings issued





SWFDP Southern Africa Evaluation (2)

- Improving interaction of NMHSs with DMCPAs
 - Progress made
 - relations with media and disaster management organizations were developed and improved in some countries
 - in other countries, assistance is still needed to develop improved working relations



SWFDP Southern Africa Evaluation (3)

- Identifying areas for improvement
 - Predicting convective weather (strong winds/gusts, heavy precipitation)
 - Shortage of surface observations
 - Getting feedback from users (media, DMCPAs)
- Improving products from NWP Centres through feedback
 - No feedback in "realtime"
 - Need to better define the feedback required
- More effort on verification is needed



SWFDP – improving forecasts and warnings

- Severe weather: heavy rain, strong winds, forecast range: up to day-5 (increased lead-time)
- Forecasting (GDPFS) and warning services (PWS)
- High-impact focus (flash-flooding, wind damage, near-shore damaging waves), and applications (e.g. AgMet)
- Forecast verification
- Climate change adaptation
- Forecasting gaps:
 - Tropical convection, rapid on-set, localized events
 - Lack of forecasting tools in the very-short-range (< 12h)
 - Little or no radar coverage, few real-time observations
- Warning services gaps:
 - Relations with disaster management, civil protection, media
 - Warning criteria, SOP, reach, cultural practices, quality assurance
 - Inadequate monitoring, verification
 - Overall managment of warnings programme



SWFDP – training activities

- Forecasters have wide range of education, basic skills, motivation, participation
- Annual joint GDPFS (forecasting) and PWS training targeted for SWFDP needs (Srn-Africa, Ern-Africa, Se-Asia)
- In-Country touring training team-of-2 (South Pacific Islands)
- SWFDP candidates at WMO collaborated training (e.g. ECMWF, DWD, Verification Methods)
- Severe weather
- Probabilistic forecasting



Hong Kong Observatory July 2011



SWFDP – Cooperating with Research

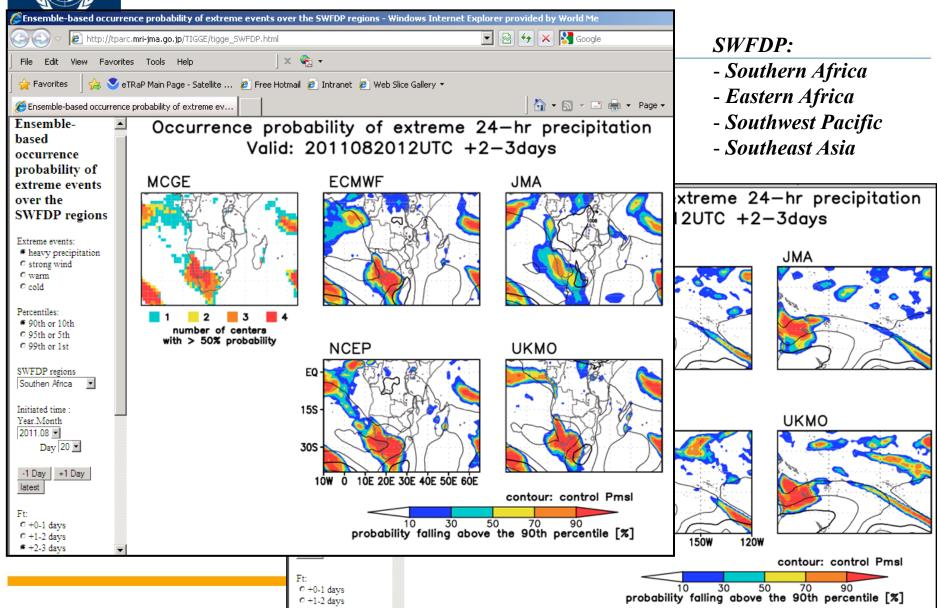
... incorporating promising research outputs into real-time SWFDP demonstrations ...

World Weather Research Programme

- GIFS TIGGE Tropical Cyclone track; extreme events (wind, precip, temps; 48-hour delay from real-time)
- Forecast Verification Research
- Nowcasting Research very short-range forecasting (< 12h)
- Sub-seasonal forecasting (monthly to seasonal)
- Public weather services & DRR, with WG SERA



TIGGE/GIFS products for SWFDP (MRI-JMA)





SWFDP - Improving severe weather forecasting and warning services

Thank you!

Peter Chen <u>pchen@wmo.int</u>
Alice Soares <u>asoares@wmo.int</u>