

World Meteorological Organization

Weather • Climate • Water

Metadata and Data Models in the WMO Information System

Steve Foreman, WMO Chief Data Representation, Metadata and Monitoring

WMO; OBS.WIS

Weather

· Climate
· Water

Contents

- WMO Information System
- WIS Discovery Metadata
- WMO data representations





World Meteorological Organization

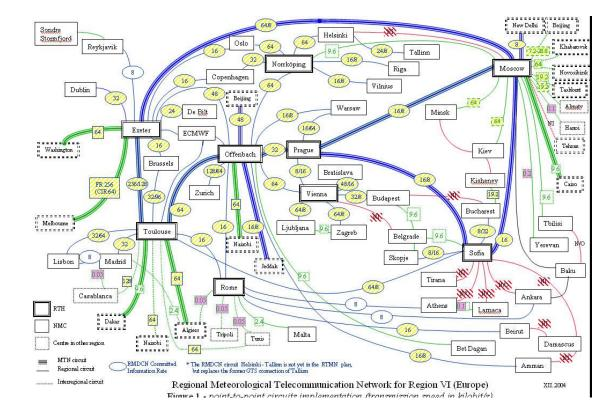
Weather • Climate • Water

WMO Information System

Operational information exchange

Needs

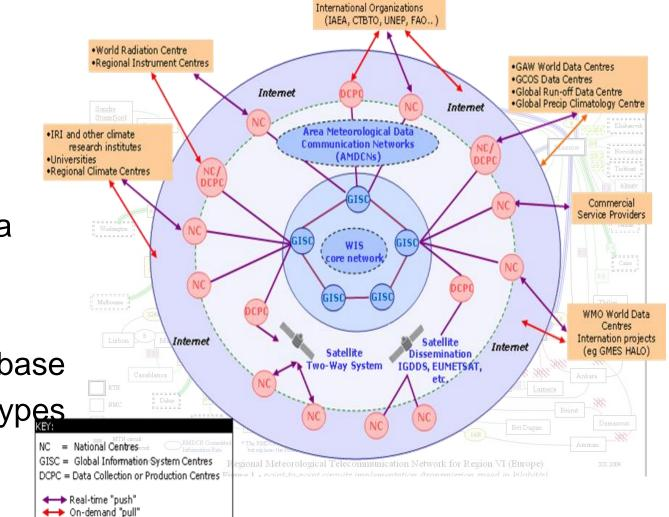
- Reliable
- Efficient
- Defined data
- Predictable



Operational information exchange

Needs

- Reliable
- Efficient
- Defined data
- Predictable
- Broad user base
- Many data types
- Responsive



WIS

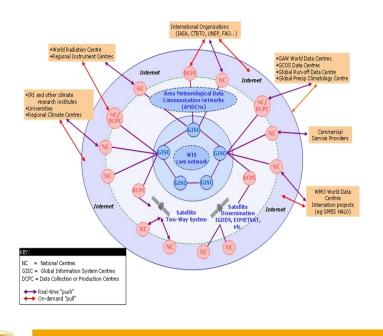
Centres GISC International Organizations (IAEA, CTBTO, UNEP, FAO..) •World Radiation Centre Regional Instrument Centres •GAW World Data Centres GCOS Data Centres Internet •Global Run-off Data Centre Global Precip Climatology Centre Internet Area Meteorological Data Communication Networks (AMDCNs) •IRI and other climate research institutes •Universities •Regional Climate Centres Commercial Service Providers WIS core network WMO World Data Centres Satellite Internation projects Internet Satellite (eg GMES HALO) Satellite Dissemination / wo-Way System IGDDS, EUMETSAT, etc. NC = National Centres GISC = Global Information System Centres DCPC = Data Collection or Production Centres Real-time "push" On-demand "pull"

Global Information System Centre

- Global exchange
- Global supply
- Metadata catalogue
- Training

WIS

CentresGISCDCPC

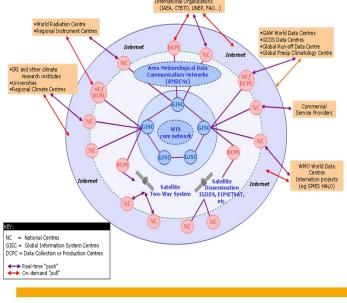


Data Collection or Production Centre

- International role
 - Communications
 - Computation
 - Products
 - Data collection

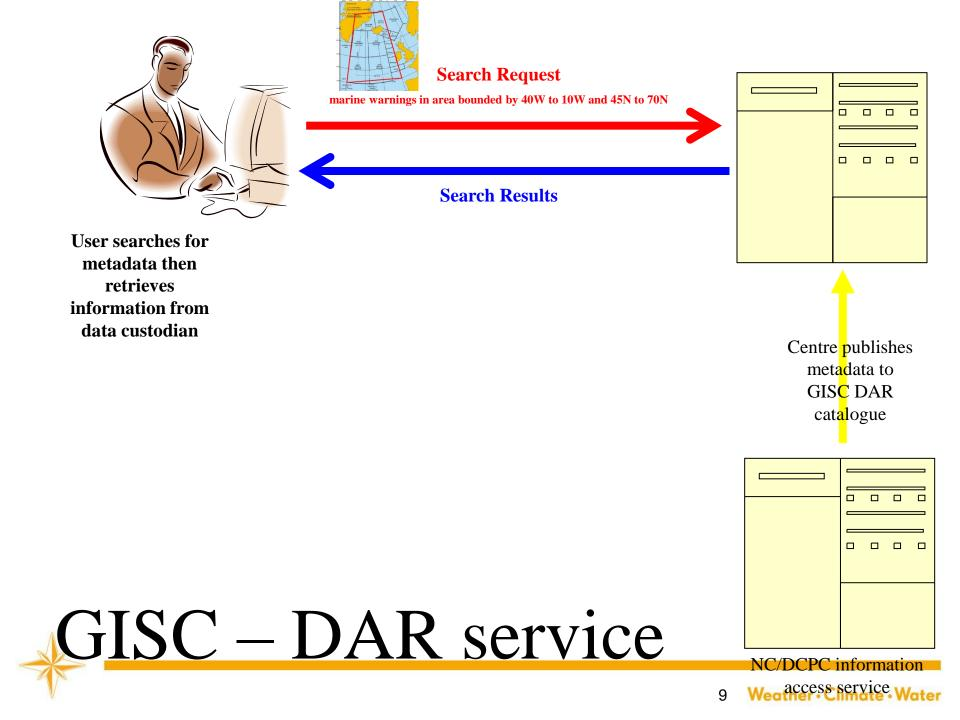
WIS

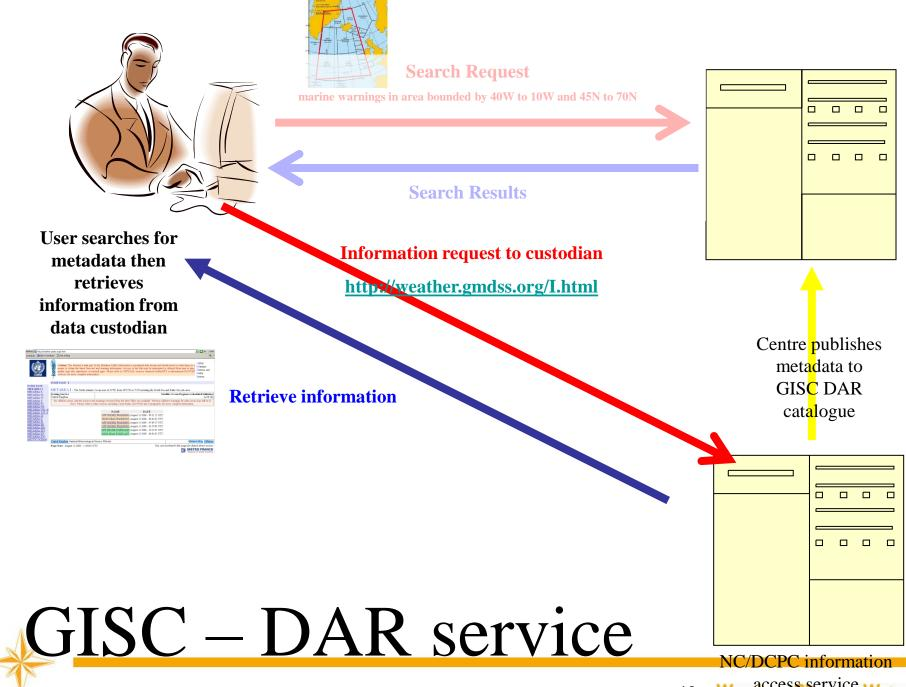
Centres GISC DCPC NC



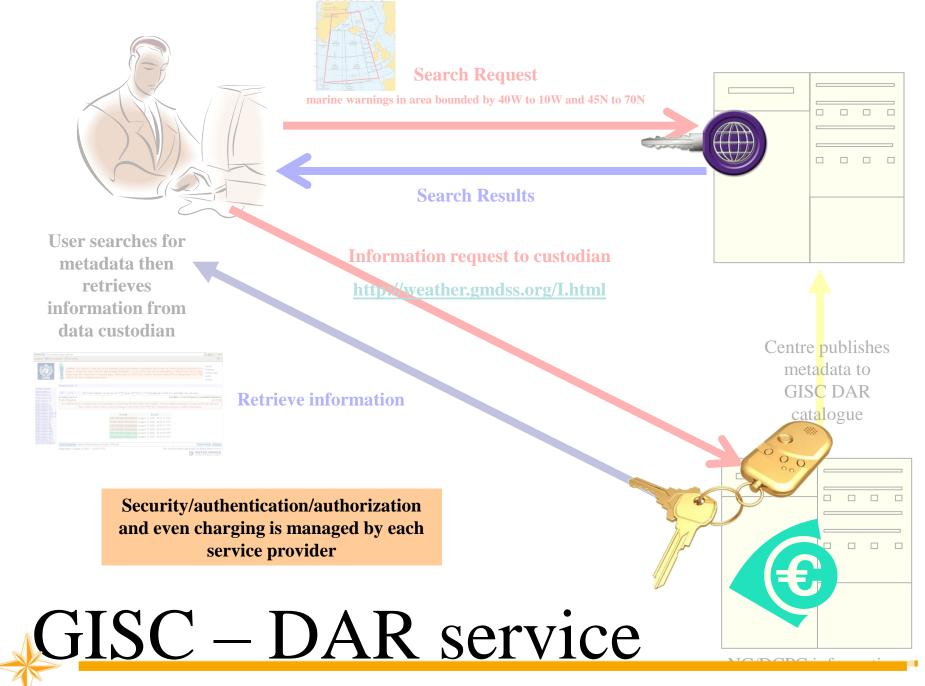
National Centre

- National role
 - Collect data
 - products
 - Distribute WIS products
 - Could be many NCs





10 Weather Stringte Water



Weather · Climate · Water



World Meteorological Organization

Weather • Climate • Water

WIS Discovery Metadata

WIS Discovery Metadata

- Purpose
 - Users find relevant information in WIS
 - Information needed to manage WIS information flow
- ISO 19115
 - Standard practices defined
 - Version 1.3 approved January 2013

Metadata challenges

- Level of detail
 - Enough to identify data
 - Little enough not to discourage data owners
- Language
 - Data owners responsible for metadata
 - Free text difficult to translate
 - Keywords limit ability to describe new data
- Not all information geo-referenced
 - Space weather





World Meteorological Organization


Weather • Climate • Water

WMO data representations

WMO Data Representations

- Origin
 - Operational weather forecasting
 - Predictable form and content
 - Small
 - Unambiguous
- Characteristics
 - Strong regulation
 - Slow to change
 - Little take-up outside World Weather Watch

Traditional Alphanumeric Codes



- Human readableCompact
- Difficult to add new information
- Hardwired programming
- Most information implicit

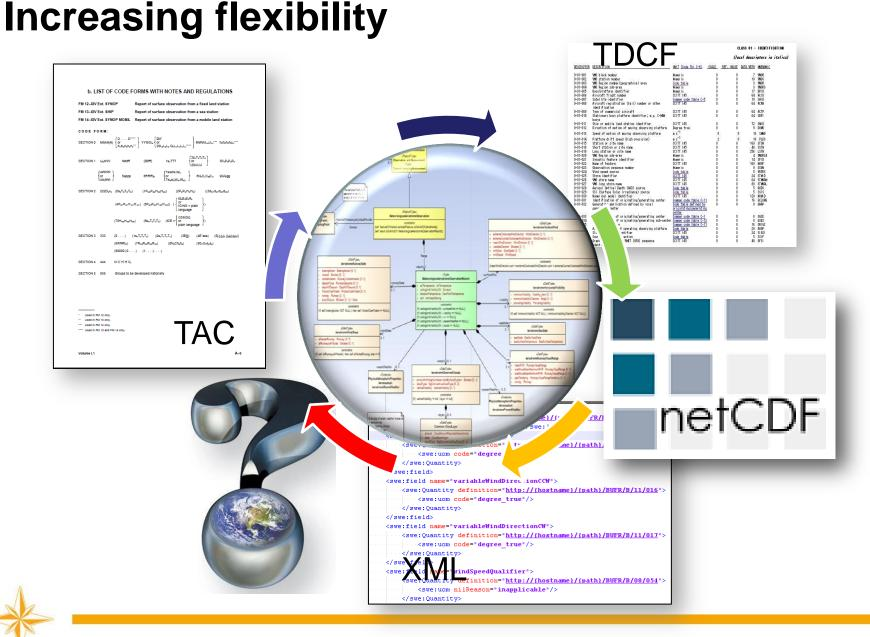
Table Driven Code Forms

				C	CLASS 01 - IDENTIFICATION (<i>local descriptors in italics</i>)		
				(10			
DESCRIPTOR	DESCRIPTION	UNIT (Code Tbl C-6)	SCALE	REF. VALUE	<u>data woth</u>	MIEMONIC	
0-01-001	WMO block number	Numer ic	0	0	7		
0-01-002	WMD station number	Numeric	0	0	10		
0-01-003	WMO Region number/geographical area	Code table	0	0	3		
0-01-004	WMD Region sub-area	Numer ic	0	0	3		
0-01-005	Buoy/platform identifier	Numeric	0	0		BPID	
0-01-006	Aircraft flight number	CCITT IA5		0		ACID	
0-01-007	Satellite identifier	Common code table C-5		0	10		
0-01-008	Aircraft registration (tail) number or other identification	CCITT IA5	0	0	64	ACRN	
0-01-009	Type of commercial aircraft	CCITT IA5	0	0	64	ACTP	
0-01-010	Stationary buoy platform identifier; e.g. C-MAN buoys	CCITT IA5	0	0	64	SBPI	
0-01-011	Ship or mobile land station identifier	CCITT IA5	0	0	72	SMID	
0-01-012	Direction of motion of moving observing platform	Degree true	0	0	9	DOMO	
0-01-013	Speed of motion of moving observing platform	m s ⁻¹	0	0		SMMO	
0-01-014	Platform drift speed (high precision)	m s ⁻¹	2	0		PLDS	
0-01-015	Station or site name	CCITT IA5	0	0		STSN	
0-01-018	Short station or site name	CCITT IA5	0	0	40		
0-01-019	Long station or site name	CCITT IA5	0	0		LSTN	
0-01-020	WMO Region sub-area	Numeric	0	0		WMORS4	
0-01-021	Synoptic feature identifier	Numer ic	0	0		SFID	
0-01-022	Name of feature	CCITT IA5	0	0		NAOF	
0-01-023	Observation sequence number	Numer ic	0 0 0 0 0 0	0		OSQN	
0-01-024	Wind speed source	Code table	0	0	5		
0-01-025	Storm identifier	CCITT IA5	0	0		STMID	
0-01-026	WMD storm name	CCITT IA5	0	0		STMNAM	
0-01-027	WMD long storm name	CCITT IA5	0	0		STMNAL	
0-01-028	Aerosol Optical Depth (AOD) source	Code table	0	0		AODS	
0-01-029	SSI (Surface Solar Irradiance) source	Code table	0	0		SSIS	
0-01-030	Numerical model identifier	CCITT IA5	0	0		NUMI D	
0-01-031	Identification of originating/generating center	Common code table C-11		0		GCLONG	
0-01-032	Generating application defined by local generating center	Code table defined by or ig inating/generating		0	8	gnap	
0-01-033	Identification of originating/generating center	center Common code table C-1	0	0	8	OGCE	
0-01-034	Identification of originating/generating sub-center			0	8	GSES	
0-01-035	Originating center	Common code table C-11		0		ORI GC	
0-01-036	Agency in charge of operating observing platform	Code table	0	0		AOOP	
0-01-037	SIGMET sequence identifier	CCITT IA5	0	0		SIGSI	
0-01-038	Source of sea ice fraction	Code table	0	0		SSIF	
0-01-039	Graphical Forecast AIRMET (GFA) sequence identifier	CCITT IA5	0	0		GFSI	

Define structure

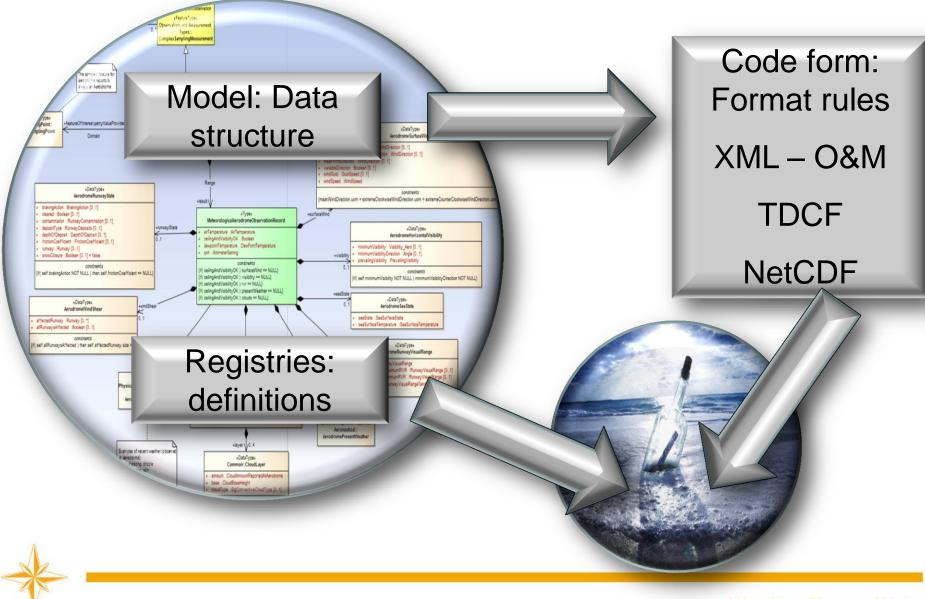
- Elements defined by tables
- Can add new data
- Data compression
- Tables not sent with data
 - "Local" tables





19 Weather • Climate • Water

WMO Logical Data Model



WMO Logical Data Model status

Progress

- Based on Observations and Measurements
- Created aviation XML
- Compatible with Table
 Driven Code Forms

Aspirations

- Control data descriptions
- Meteorological formats "members of same family"
 - TDCF
 - XML
 - NetCDF





World Meteorological Organization

Weather • Climate • Water

Thank you for your attention

sforeman@wmo.int

www.wmo.int